Quarterly Highway Program Status Report

Orange County Transportation Authority



Interstate 5 Projects



Project	Measure Project	Cost
Pico to Vista Hermosa Vista Hermosa to PCH	M2 M2	\$113 million \$76 million
PCH to San Juan Creek Ortega Interchange	M2 M2 M2	\$70 million \$81 million
El Toro Road Interchange SR-73 to El Toro Road I-405 to SR-55	M2 M2 M2	\$3 million \$535 million \$10 million
SR-55 to SR-57	M2	\$47 million

2013

Legend:

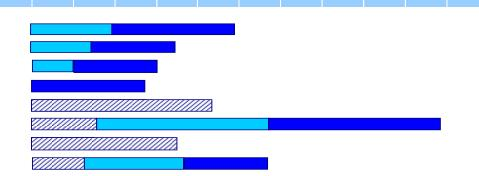


d: Environmental Final Design Construction

Data June 2013 Date:

Pico to Vista Hermosa Vista Hermosa to PCH PCH to San Juan Creek Ortega Interchange El Toro Road Interchange SR-73 to El Toro Road I-405 to SR-55 SR-55 to SR-57

Forecast Schedule



2014 2015 2016 2017 2018 2019 2020 2021 2022 2023

State Route 55 Projects

June 2013

Date:

Santa Ana	Project	Measure Project	Cost
55 Irvine	I-405 to I-5 I-5 to SR-91	M2 M2	\$275 million \$3 million

	Forecast Schedule	2013 2014 2015 2016 2017 2018 2019 2020 2021 2022 2023
Legend: Environmental Final Design Construction	I-405 to I-5 I-5 to SR-91	
Data hma 0040		

State Route 57 Projects



Project	Measure Project	Cost
Katella to Lincoln	M2	\$39 million
Orangethorpe to Yorba Linda	M2	\$58 million
Yorba Linda to Lambert	M2	\$57 million
Orangewood to Katella	M2	\$500 thousand
Lambert to Tonner Canyon	M2	\$3 million

Forecast Schedule

2013 2014 2015 2016 2017 2018 2019 2020 2021 2022 2023

Legend:

Final Design Construction

Environmental

Katella to Lincoln Orangethorpe to Yorba Linda Yorba Linda to Lambert Orangewood to Katella Lambert to Tonner Canyon



June 2013

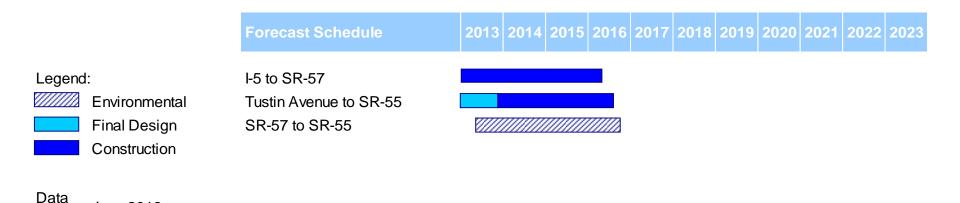
State Route 91 Projects

Full	Vorba Linda Placentia		
Anaheim	~	5	3
	Villa Park Orange	241	1

June 2013

Date:

Project	Measure Project	Cost
I-5 to SR-57	M2	\$68 million
Tustin Avenue to SR-55	M2	\$49 million
SR-57 to SR-55	M2	\$9 million



Interstate 405 Projects



Date:

Project	Measure Project	Cost
I-405/SR-22 Interchange	M1	\$120 million
I-405/I-605 Interchange	M1	\$170 million
SR-55 to I-605	M2	\$1,299 million
SR-33 to Irvine Center Dr Aux	-	\$6 million
University Dr to Sand Canyon	-	\$8 million
I-5 to SR-55	M2	\$8 million

Forecast Schedule 2013 2014 2015 2016 2017 2018 2019 2020 2021 2022 2023 Legend: I-405/SR-22 Interchange I <t

Grade Separation Projects





Project	Measure Project	Cost
Raymond Avenue	M2	\$98 million
State College Boulevard	M2	\$80 million
Placentia Avenue	M2	\$70 million
Kraemer Boulevard	M2	\$66 million
Orangethorpe Avenue	M2	\$107 million
Tustin Avenue/Rose Drive	M2	\$91 million
Lakeview Avenue	M2	\$105 million
Sand Canyon Avenue	M2	\$56 million

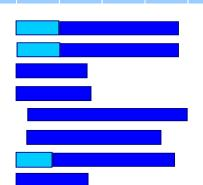
Forecast Schedule

Legend:



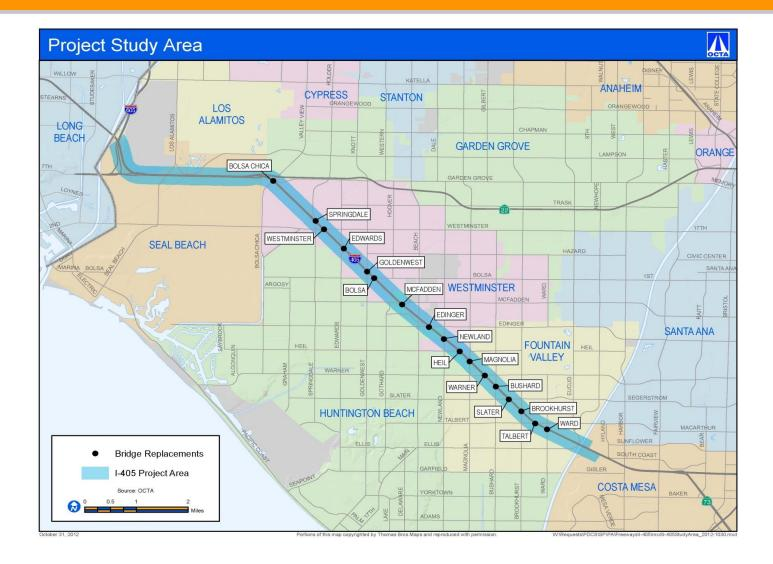
Environmental Final Design Construction

Data Date: June 2013 Raymond Avenue State College Boulevard Placentia Avenue Kraemer Boulevard Orangethorpe Avenue Tustin Avenue/Rose Drive Lakeview Avenue Sand Canyon Avenue



2013 2014 2015 2016 2017 2018 2019 2020 2021 2022 2023

405 Study Area



405 Build Alternatives

Alt*	General Description	Original Cost Estimate	Revised Cost Estimate With Variations**
1	Add one general purpose (GP) lane each direction (Measure M2 Project K)	\$1.3 billion	\$1.25 billion
2	Add two GP lanes each direction	\$1.4 billion	\$1.35 billion
3	Add one GP lane and one high-occupancy toll (HOT)/express lane	\$1.7 billion	\$1.47 billion

* Alt = Alternative

**Alts 1, 2, 3 – eliminates braided ramps in City of Fountain Valley (reduces costs by \$50 million) Alt 3 – truncates express lanes at Euclid Street/Ellis Street, eliminates State Route 73 connector (reduces costs by \$180 million)

Note: Costs based on scope contained in draft project report, approximately 20 percent design

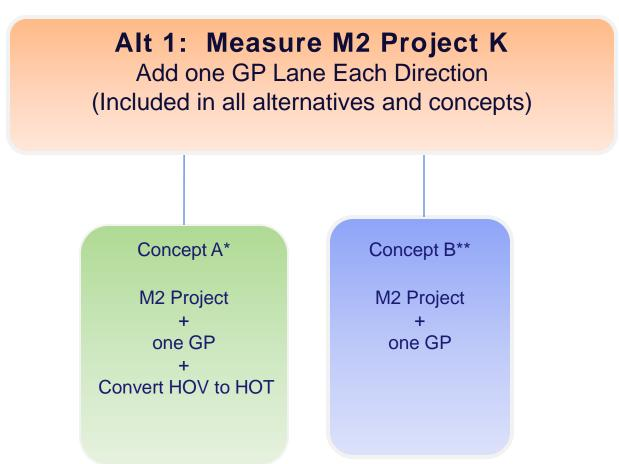


Last Several Months

- October 2012 Locally preferred alternative selected
- December 2012
- Long Beach traffic study prepared
- April 2013 Caltrans high-occupancy vehicle (HOV) lane degradation findings submitted
- January to March 2013 New concepts suggested



Locally Preferred Alt and New Concepts



*Alt 2 and convert existing single HOV lane to HOT lane

** Alt 2 variation, second northbound GP lane eliminated north of Valley View Street

Design Variation

New Alternative



Path Forward

Activity	Proceed with Alt 1 or 2*	New Alt
Recirculate supplemental draft environmental impact report/environmental impact statement (DEIR/EIS) (Long Beach traffic)	July 2013	July 2013
Proceed with preliminary design and right-of-way tasks**	July 2013	July 2013
Complete screening new concept(s)	August 2013	August 2013
Return to the Board of Directors with findings***	September 2013	September 2013
Develop/recirculate supplemental DEIR/EIS	N/A	March 2015
Select preferred alternative (Project Development Team)	October 2013	April 2015
Issue design-build request for proposals	Fall 2014	Fall 2015
Design-complete construction of project	Early 2020	Early 2021

* With design variation within the footprint of existing alternatives

** Tasks common to all alternatives

***Board of Directors direction on new concept or alternative selection



- Advance project development of M2 Project K (Alt 1)
- Initiate preliminary design and right-of-way tasks
- Screen Concept A and Concept B
- Reconvene SWG and PWG (June and Aug/Sept 2013)
- Reconvene Technical Working Group (August 2013)
- Return to the Board of Directors (September 2013)